

#### ORDER

On March 14, 2022, the Commissioners' Court of Hopkins County, Texas, met in Regular Session. During such session the court considered a request from Alexander Schell Alt for the closure of a portion of County Road 4746 as further described as that portion of County Road 4746, beginning at approximately 2,250 feet east of its intersection with County Road 4749 (red dotted line on map) to its point of eastern termination approximately 2,000 feet further east (blue dotted line on map) attached hereto.

A motion was made, seconded and carried with a majority vote of the court for approval of the closure of a portion of County Road 4746 located in Precinct 4 of Hopkins County, Texas.

**APPOINTED AND APPROVED** by the Hopkins County Commissioners' Court at the regularly scheduled meeting on the <u>14<sup>th</sup></u> day of <u>March, 2022</u>.

Robert Newsom, Hopkins County Judge

Mickey Barker, Commissioner, Pct. 1

Wade Bartley, Commissioner, Pct. 3

Greg Anglin, Commissioner, Pct. 2

Joe Price, Commissioner, Pct. 4

Instigd COUNTY CELERK ATTEST: Tracy Smith b Mological Contraction of the second s 

# North Hopkins ISD

#### 1994 FM 71 West Sulphur Springs, TX 75482 903-945-2192 FAX 903-945-2531 Brian Lowe, Superintendent

Date: February 16, 2022

To: Hopkins County Clerk's Office

Re: Proposed Closure of a Portion of County Road 4746

Regarding the petition submitted by Mr. Alex Alt for the closure of County Road 4746, beginning at approximately 2,250 feet east of its intersection with County Road 4749 to its point of eastern termination approximately 2000 feet further east, the North Hopkins Independent School District has reviewed the petition and has no objections.

Thank you, Brian Lowe ave

Superintendent, North Hopkins ISD 903-945-2192

### WE, THE UNDERSIGNED, DO REQUEST THAT THE HOPKINS COUNTY COMMISSIONERS' COURT CLOSE AND ABANDON THE FOLLOWING COUNTY ROAD

THAT PORTION OF COUNTY ROAD 4746, BEGINNING AT APPROXIMATELY 2, 250 Fr. EAST OF IT'S INTERSECTION WITH COUNTY ROAD 4749 (RED DOTTED LINE ON MAR) TO ITS POUT OF EASTERN TERMINATION APPROXIMATELY 2,000 FEET FURTHER EAST (BLUE POTTED LINE ON MAP),

#### SIGNATURES

Micht.



ALT ALEX


#### PRINTED NAME & ADDRESS

DAKOTA JERNIGAN 3075 CO. ROAD 4744 S.S. T DANNY EVANS 166 EUANIS LANE S.S. TV Defra EVANS 166 EVANSLASS.TX. Michael Pitts 3500 Farm Rd 71W 55 TX 75438 1084 Cr. 4749 SS TX 75482

Kathy Rogers 9453 Farm Rd. 55 Tx 75482 KEIN M COURT 8780 FM71 W 55 TX 75482

\$700 FM71W 55, TX 75482 CIODW Court

HOGER RANCH SULPHOR SPRALS TX 75482



That portion of County Road 4746, beginning at approximately 2,250 feet east of its intersection with County Road 4749 (denoted above with the dotted red line) to its point of eastern termination approximately 2,000 feet further east (denoted in the picture with a dotted blue line).



That portion of County Road 4746, beginning at approximately 2,250 feet east of its intersection with County Road 4749 (denoted above with the dotted red line) to its point of eastern termination approximately 2,000 feet further east (denoted in the picture with a dotted blue line).

This certificate is attached to a \_\_\_\_ page document, dealing with <u>PETITION FOR CLOSING OR ABANDONMENT OF A COUNTY ROAD.</u>

I certify and declare that I have lawfully obtained the signatures on the preceding page as required by the Hopkins County Commissioners' Court.

2/14/22 Dated: Settlor: (Signed)

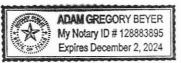
WITNESS OF SIGNATURE

STATE OF:	TEXAS
COUNTY OF:	DALLAS

Before me, on this day personally appeared Alexander Schell Alt, known to me, or proved by production of valid State or Federal issued photographic identification, to be the person whose name is subscribed above and acknowledged to me that he executed the same for the purposes and consideration therein expressed.

Given under my hand and seal of office this <u>14</u> day of <u>February</u>, 20<u>22</u>.

[seal]



Notary Public

# **PUBLIC NOTICE**

24 JAN 22 AH10:43

## PURSUANT TO SECTION 251.052 OF THE TRANSPORTATION CODE AN APPLICATION IS BEING MADE TO CLOSE AND ABANDON A ROAD:

That portion of County Road 4746, beginning at approximately 2,250 feet east of its intersection with County Road 4749 to its point of eastern termination approximately 2,000 feet further east. GeoID: 155855

JANUARY 24, 2022, PER ACTION BY THE HOPKINS COUNTY COMMISSIONER OF PRECINCT FOUR TOOK THIS ROAD UNDER REVIEW AND IS CONSIDERING CLOSING AND ABANDONING THIS PORTION OF THE ROAD 4746. NOTICE SHALL BE POSTED FOR TWENTY (20) DAYS.

IF YOU HAVE COMMENTS OR OBJECTIONS, PLEASE CONTACT THE HOPKINS COUNTY COMMISSIONER AT (903)438-4034 ON OR BEFORE FEBRUARY 14<sup>TH</sup>, 2022 AT 9:00 A.M.

SIGNED THIS DAY 21 OF Game	_ 2022.
	DONNA L GOINS Notary Public STATE OF TEXAS mmission Expires 12/05/2025 otary ID# 13137140-6
CAME TO HAND ON THE <u>24</u> DAY OF <u>J9n</u> , <u>2D22</u> THREE COPIES OF THE ABOVE NOTICE PRESENTED TO ME BY THE CO	ZAT <i>ID: 49A</i> p.m. Ommissioner of
PRECINCT FOUR OF HOPKINS COUNTY, TEXAS ON THE	
<u>Jan</u> , <u>2022</u> . ONE COPY WAS POSTED AT THE COL ONE AT <u>HopkinsCounty Cletks office Board</u>	
THE THIRD AT hocstion on County Road 4746	JOHN BEADLE Constable PCT 2 Hopkins County

JOHN BEADLE, CONSTABLE, #2 HOPKINS COUNTY, TEXAS

#### HOPKINS COUNTY APPRAISAL DISTRICT

P O Box 753 • 109 College Street • Sulphur Springs, TX 75483 Phone (903) 885-2173 • Fax (903) 885-2175 E-mail: chief@hopkinscad.com • Website: www.hopkinscad.com

February 21st,2022

I, Cathy N. Singleton, Chief Appraiser of the Hopkins County Appraisal District, submit the following information as to the identity of abutting landowners to CR 4746. There is only one landowner that has properties that have boundaries along this County Road, which is the same owner requesting this change.

R13394	Alexander & Jaxie Alt	64.499 acres
R13406		86.500 acres
R13407		35.820 acres
R13398		90.700 acres


<u>Signature</u> <u>Cathy N. Singleton</u>

Printed Name



SUBSCRIBED AND SWORN TO before me on this the

day of FEBRUARS , 2022 tande gray Notary Public, State of Texas





1286 S. Texas St. Sulphur Springs TX, 75482

Phone: 903-439-6217

To whom it may concern,

In regards concerning a request to closing Hopkins County Road 4746, beginning at approximately 2,250 Feet east of its intersection with Hopkins County Road 4749 to its point of Eastern termination approximately 2,000 feet further east. This Road closure request is with in Hopkins County Fire Department response area.

This said section listed above does not have any residents in this area.

There are no hazards that would prevent emergency services from accessing any area that is currently assessable at this time. After conversations with Commissioner Price we both agree that this request has all requirement fulfilled to proceed with the closure.

If you have any questions please contact my office.

Sincerely,

Hopkins County Fire Marshal Andy Endsley. 903-951-8096 email aendsley@hopkinscountytx.org